U.S. Census Bureau

Vital Statistics About Your Community

Armando Mendoza
Partnership and Data Services
U.S. Census Bureau | Los Angeles Region

September 23, 2014



Agenda

- Importance of Census Bureau Data
- Censuses, Surveys and Estimates
- Decennial Census and the American Community Survey (ACS)
- Statistics
 - Selected ACS Characteristics: Census Tract, Census Designated Place (CDP), County, and Zip Code Tabulation Area (ZCTA)
- Accessing Census Bureau Data

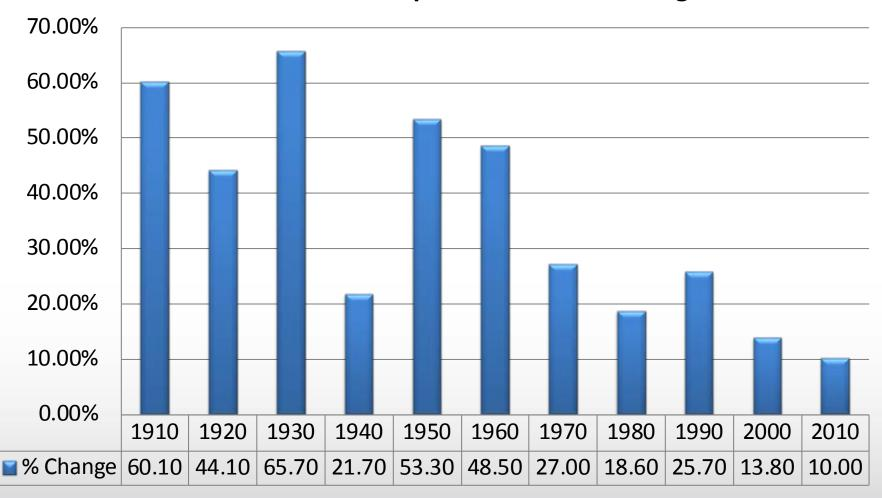
Decennial Census

- Constitutional Mandate
 - Article 1, Section 2
 - 23 Censuses since 1790

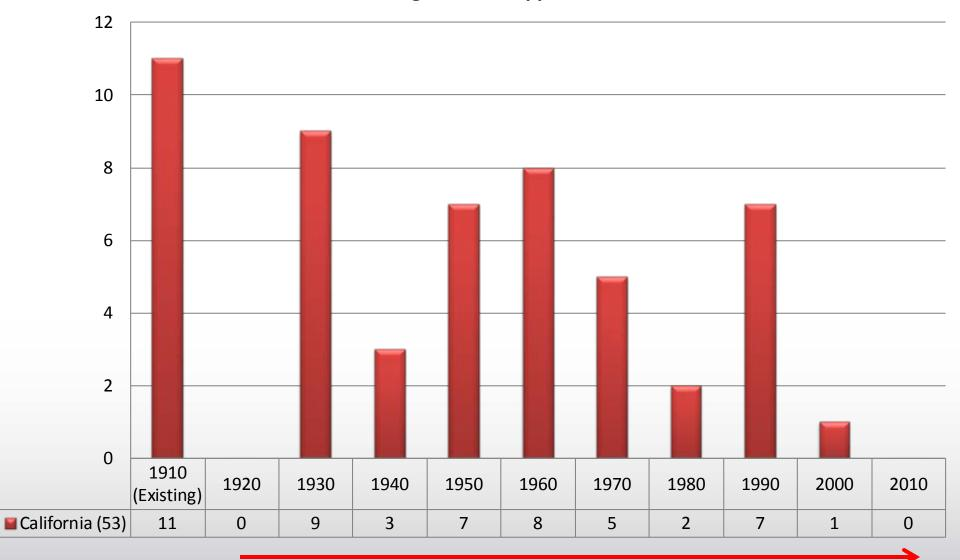


- Congressional Reapportionment
- Redistricting
- Data is used to distribute federal funds

California Resident Population Percent Change

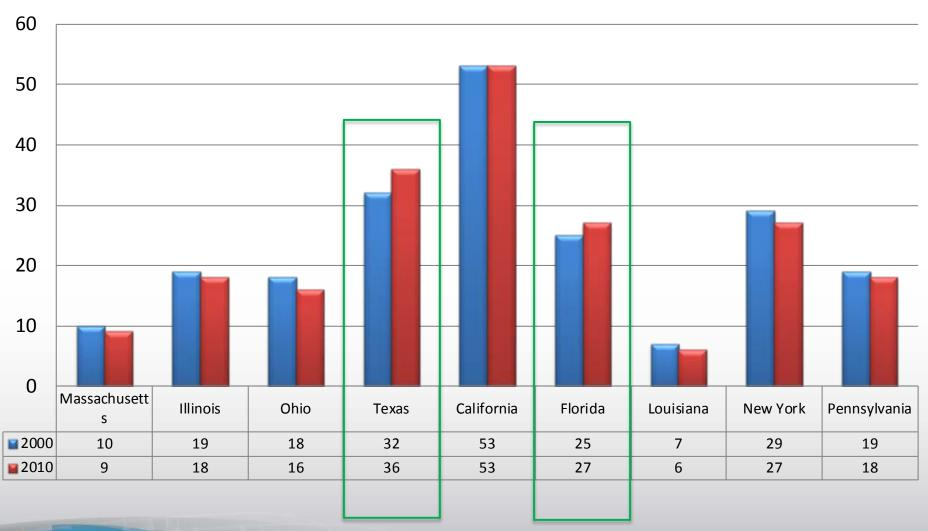


California Congressional Apportionment





Congressional Seats Apportionment



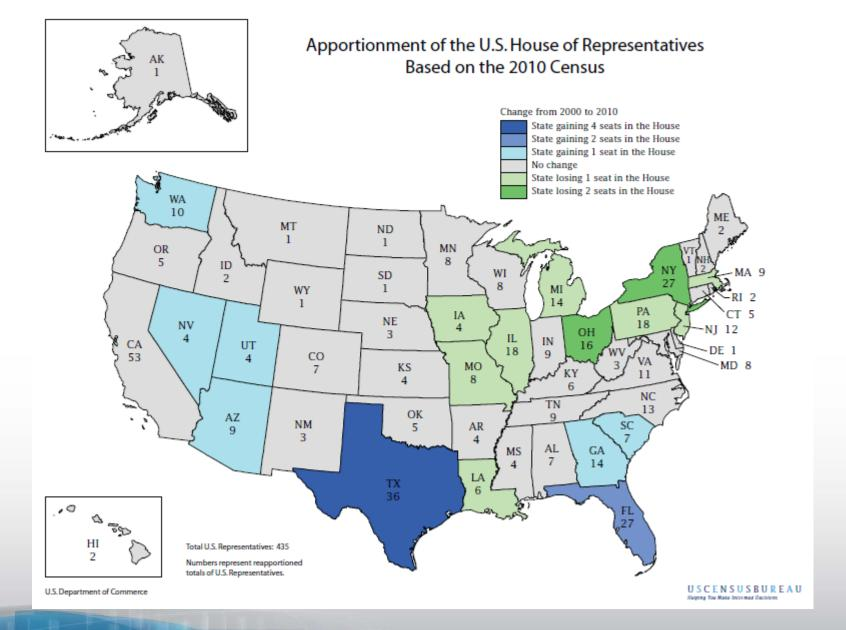
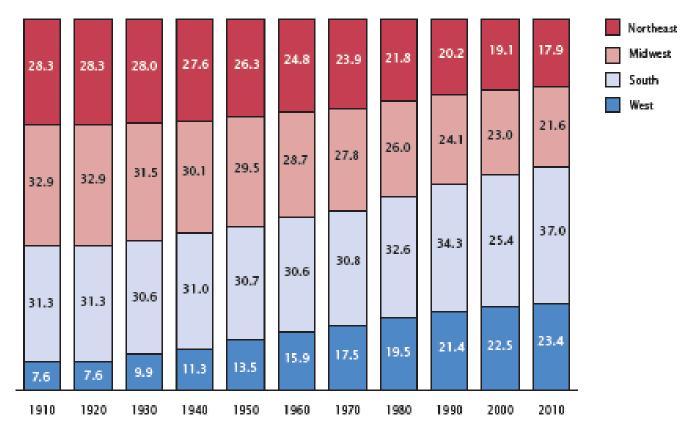


Figure 2.

Percentage Distribution of Seats in the U.S. House of Representatives by Region: 1910 to 2010

(For information on confidentiality protection, nonsampling error, and definitions, see www.census.gov/prod/cen2010/pl94-171.pdf



Sources: U.S. Census Bureau, 2010 Census at -owww.census.gov/population/apportionment»; and 2000 Gensus of Population and Housing, Population and Housing Unit Counts, United States Summary (PHC-3-1, Part 1), Table 3.

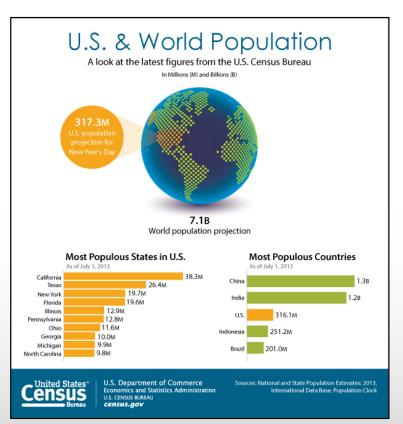
Overview

- Importance of Census Bureau Data
- Censuses, Surveys and Estimates
- Decennial Census and the American Community Survey (ACS)
- Statistics
 - Selected ACS Characteristics: Census Tract, Census
 Designated Place (CDP), County, and Zip Code Tabulation
 Area (ZCTA)
- Accessing Census Bureau Data

Censuses, Surveys and Estimates

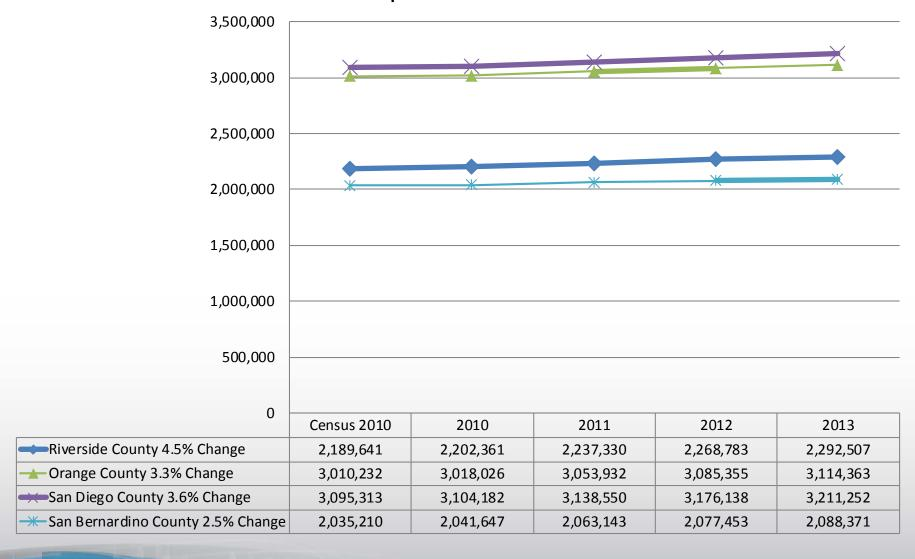
- Current Population Survey
 - Major component of national unemployment data
- National Health Interview Survey
 - Sponsored by National Health Statistics
- National Crime and Victimization Survey
 - For the Bureau of Justice Statistics
 - Collects more detailed data than police reports
- Consumer Expenditure Survey
 - Data collected contributes 80% of CPI

Population Estimates



- Population totals available for the United States, states, counties, places and Puerto Rico
- Components of change available for nation, states and counties
- Based on births, deaths and migration


Population Estimates



Source: Census 2010 and Population Estimates 2013



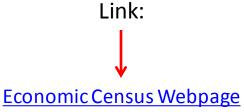
Economic Census

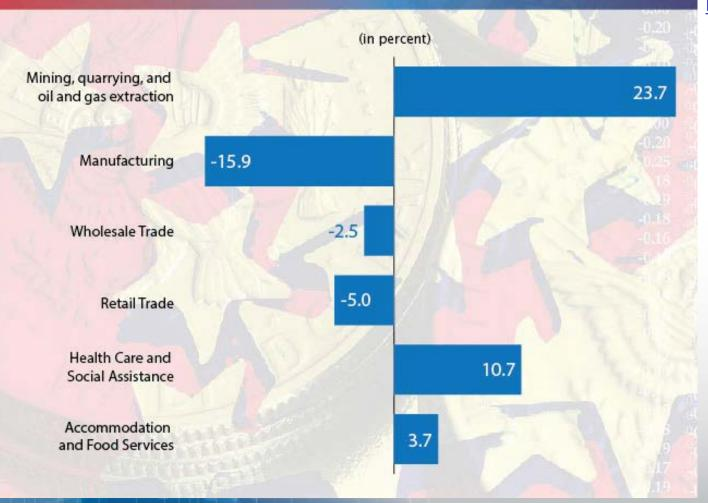


- Conducted every five years (years ending in 2 and 7)
- Provides
 information
 economic
 information down to
 the zip code level

First Look

2012 Economic Census Advance Report Shows Changes in U.S. Business Employment from 2007 to 2012







2012 Economic Census Data Release Schedule

	2014				2015				2016			
	Q1	Q2	Q3	Q4	Q1	Q2	Q3	Q4	Q1	Q2	Q3	Q4
Economic Census of the United States												
Multi-Sector												
Mining												
Utilities ^[2]												
Construction												
Manufacturing												
Wholesale Trade												
Retail Trade [3]												
Services ^[1]												
Economic Census of the Island Areas												
Annual Survey of Manufactures												
Commodity Flow Survey												
County Business Patterns												
Nonemployer Statistics												
Survey of Business Owners												

[1]: Combination of sectors: 51, 54, 55, 56, 61, 62, 71 and 81 (This is for services) [2]: Combination of sectors: 22,48-49,52, 53 (This is for Utilities & Finance)[3]: Combination of sectors: 44-45,72 (This is for Retail Trade)

Overview

- Importance of Census Bureau Data
- Census, Surveys and Estimates
- Decennial Census and the American Community Survey (ACS)
- Statistics
 - Selected ACS Characteristics: Census Tract, Census
 Designated Place (CDP), County, and Zip Code Tabulation
 Area (ZCTA)
- Accessing Census Bureau Data

ACS History

1940-2000

Decennial Census: Short Form
 & Long Form

2005

 American Community Survey Replaces Decennial Long Form

2010

 Decennial Census: Short Form Only

Differences Between Decennial Census and ACS



Every 10 Years

100 Percent Data

Official Count

Point In Time (April 1st)

ACS

Yearly

Sample Data (3.5 million year/291K monthly)

Estimates (trends/comparisons)

Period of Time (1yr, 3yr, 5yr)

ACS Period Estimates

1-Year Estimates

Geographies of 65,000 or more

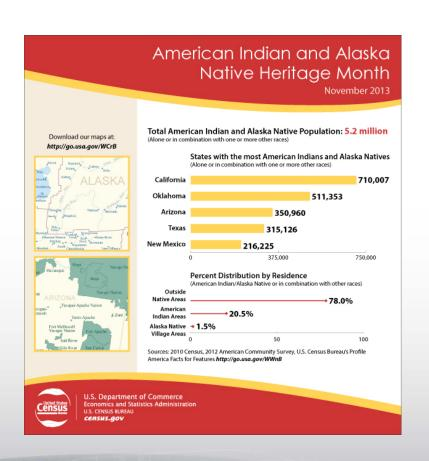
3-Year Estimates

Geographies of 20,000 or more

5-Year Estimates

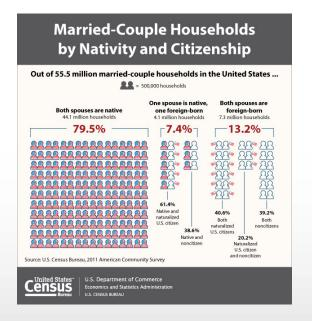
All geographies

Demographic Characteristics



- Age
- Race
- Sex
- Hispanic Origin

Social Characteristics

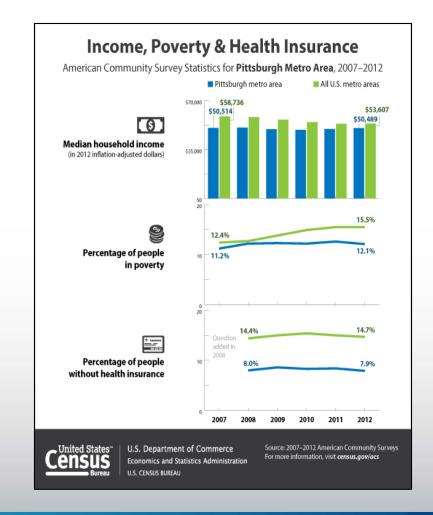


- Education
- Marital Status
- Fertility
- Grandparent/ Caregivers
- Veterans
- Disability Status

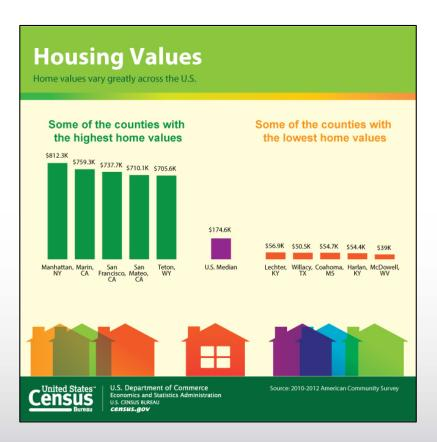
- Place of Birth
- Citizenship
- Year of Entry
- Language Spoken at Home
- Ancestry / Tribal
 Affiliation

Economic Characteristics

- Income
 - Social SecurityIncome
 - Retirement Income
- Employment Status
- Occupation
- Industry
- Commuting to Work
- Place of Work
- Health Insurance
 - o Medicare
 - Medicaid



Housing Characteristics



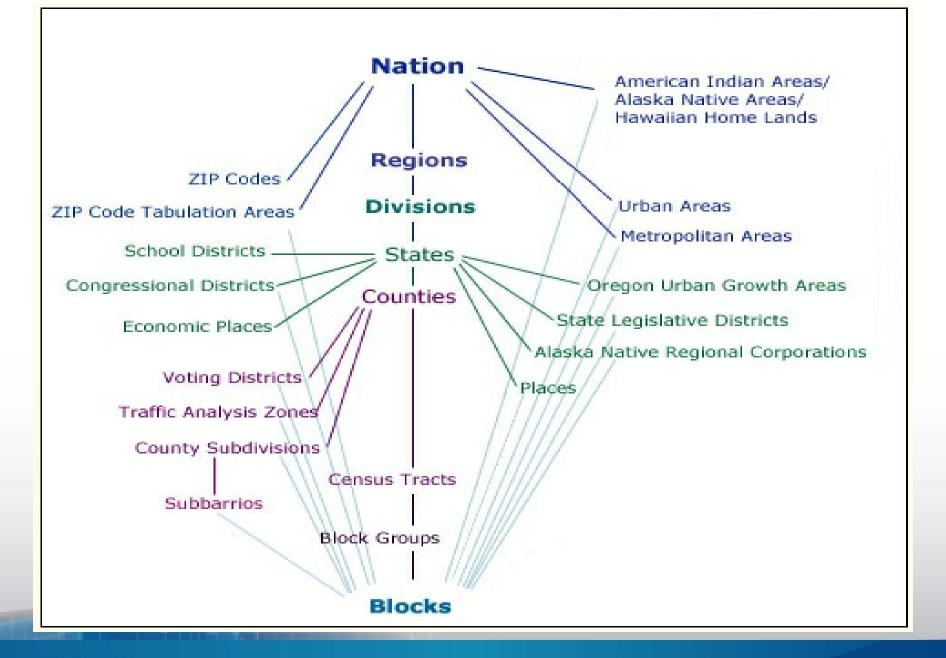
- Tenure
- Occupancy & Structure
- Housing Value
- Taxes & Insurance
- Utilities
- Mortgage/Monthly Rent

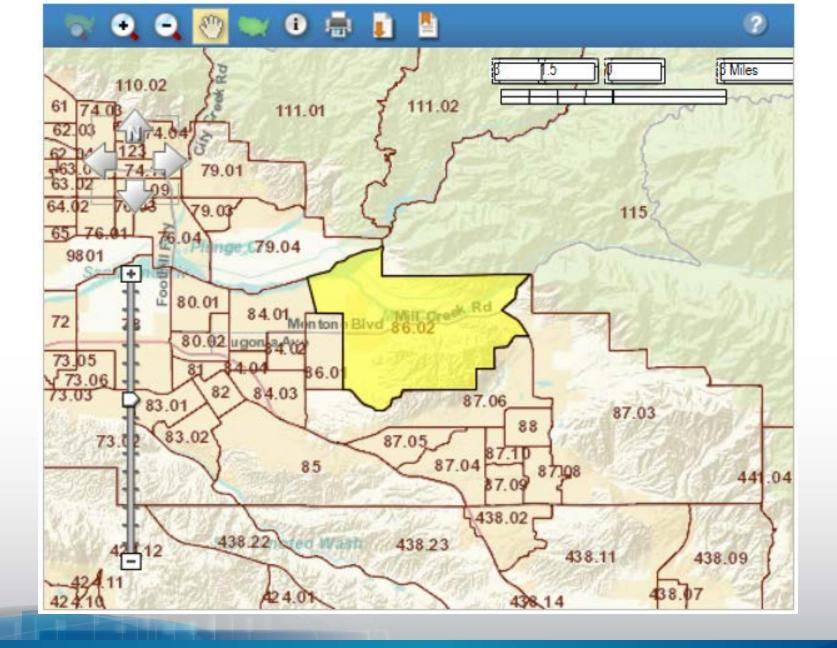
Margin of Error (MOE)

- Margin of Error Definition:
 A measure of the precision of an estimate at a given level of confidence (90%, 95%, 99%)
 - -- MOEs at the 90% confidence level for all published ACS estimates
- Confidence Interval Definition:
 A range that is expected to contain the population value of the characteristic with a known probability

Overview

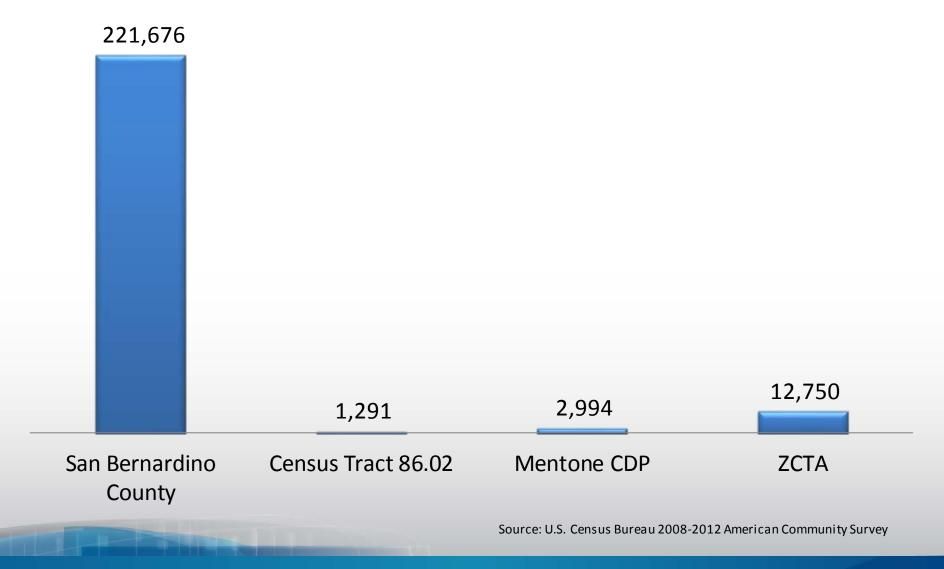
- Importance of Census Bureau Data
- Census, Surveys and Estimates
- Decennial Census and the American Community Survey (ACS)
- Statistics
 - Selected ACS Characteristics: Census Tract, Census Designated Place (CDP), County, and Zip Code Tabulation Area (ZCTA)
- Accessing Census Bureau Data





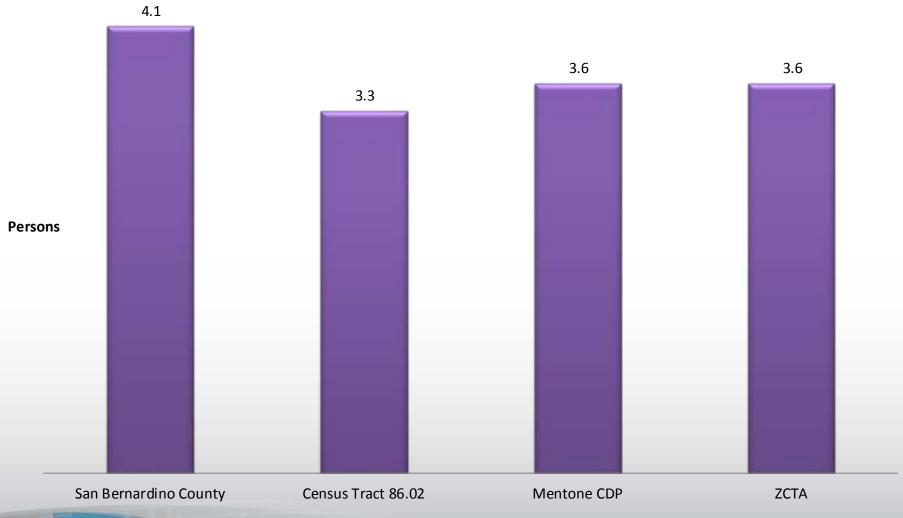


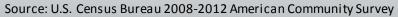
Households





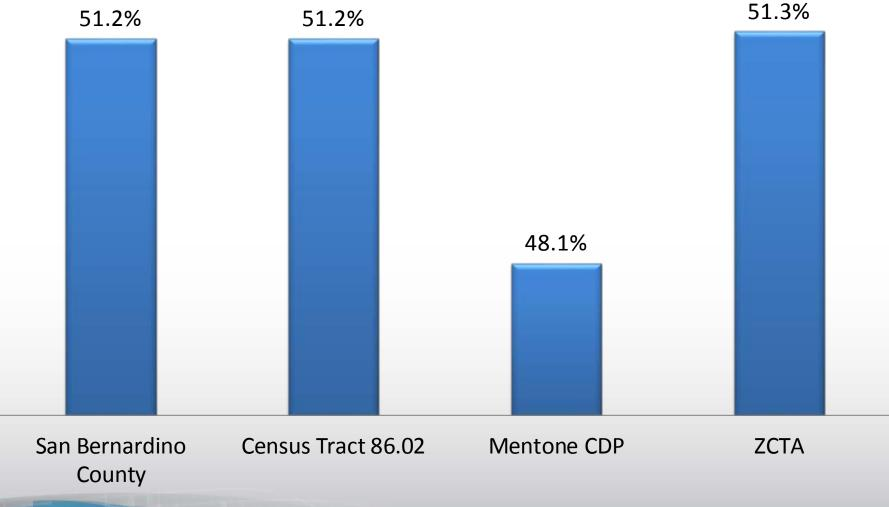
Average Family Size

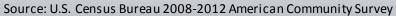




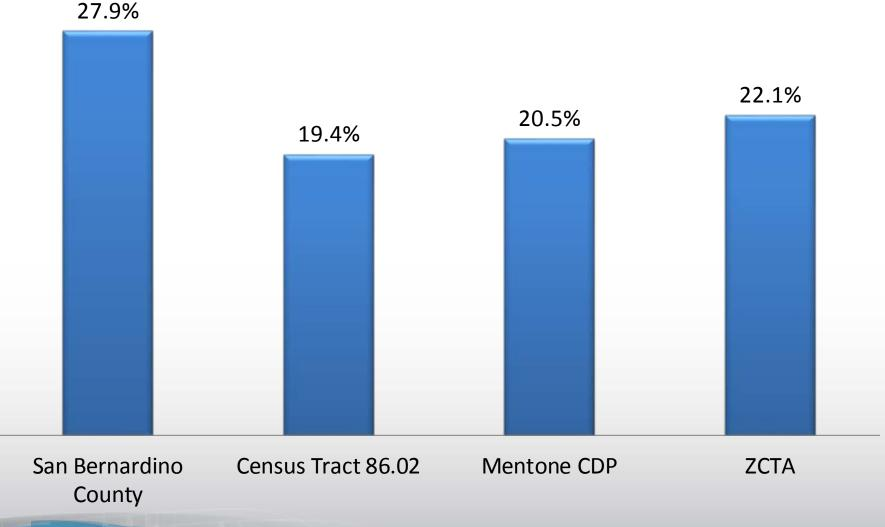


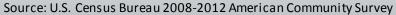
Married Couples



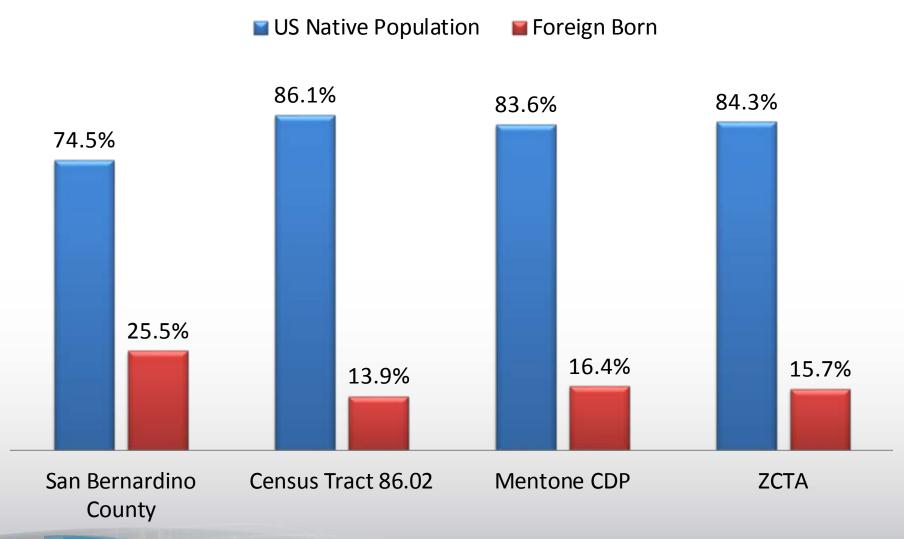


Households with Children <18 yrs. Old





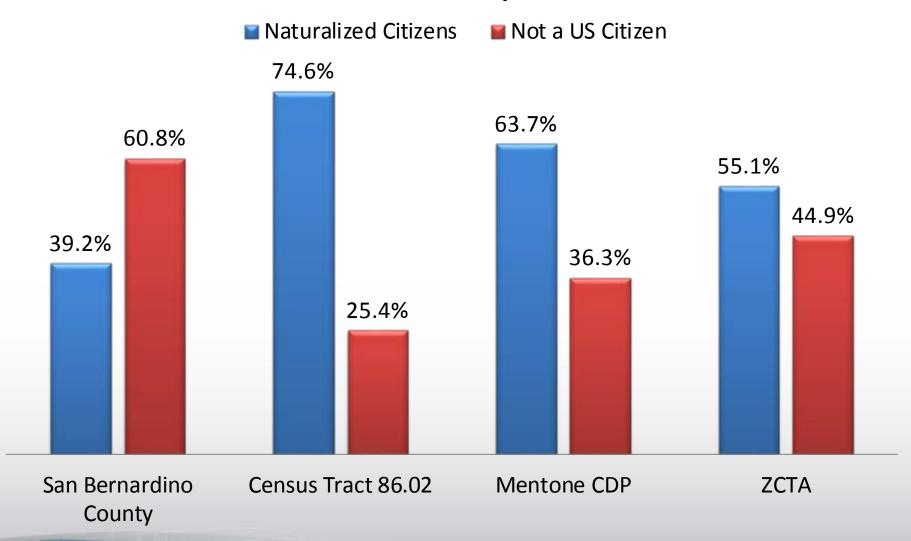
Place of Birth



Source: U.S. Census Bureau 2008-2012 American Community Survey



Citizenship

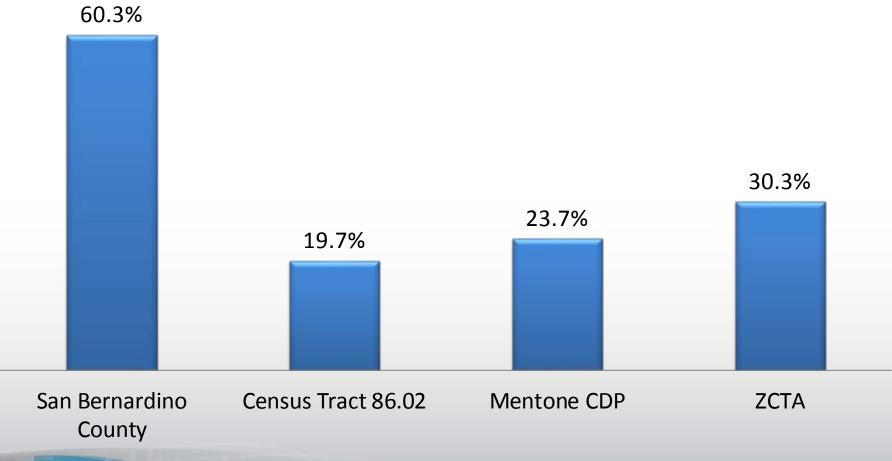


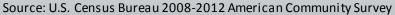
Source: U.S. Census Bureau 2008-2012 American Community Survey



Language Spoken at Home

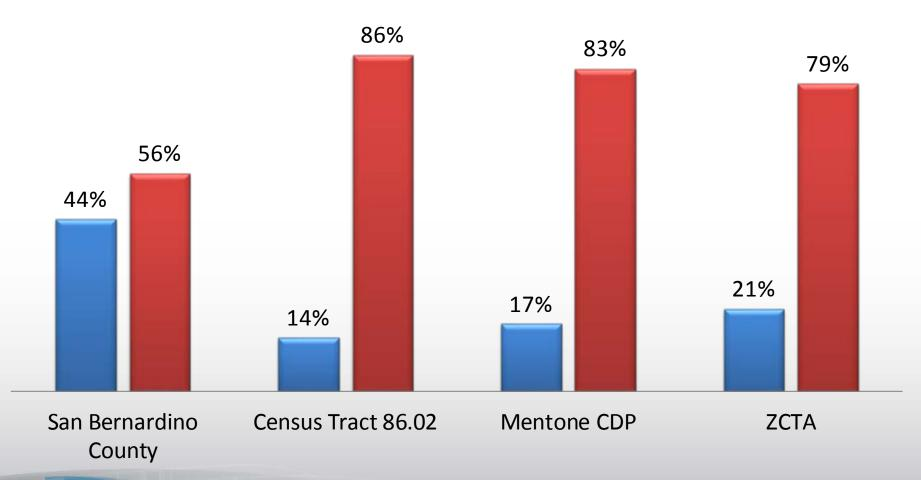
■ Speak other than English at Home





Language Spoken At Home

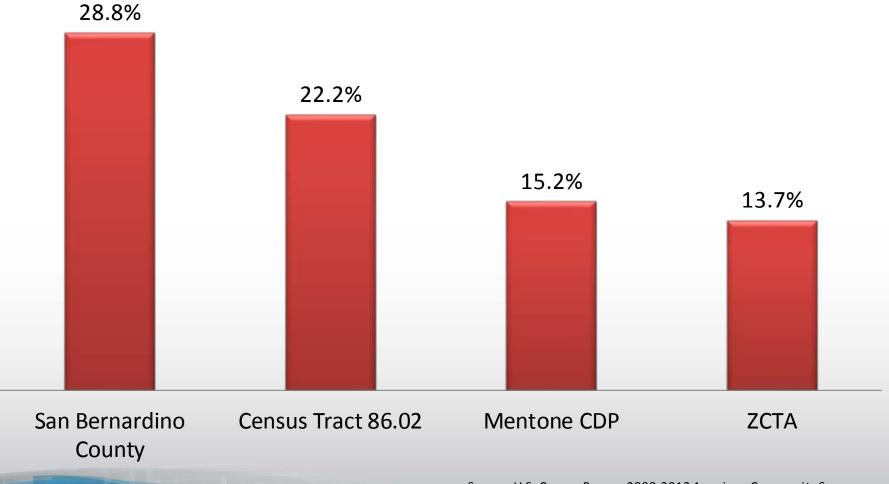
■ Spanish ■ Another Language




Source: U.S. Census Bureau 2008-2012 American Community Survey



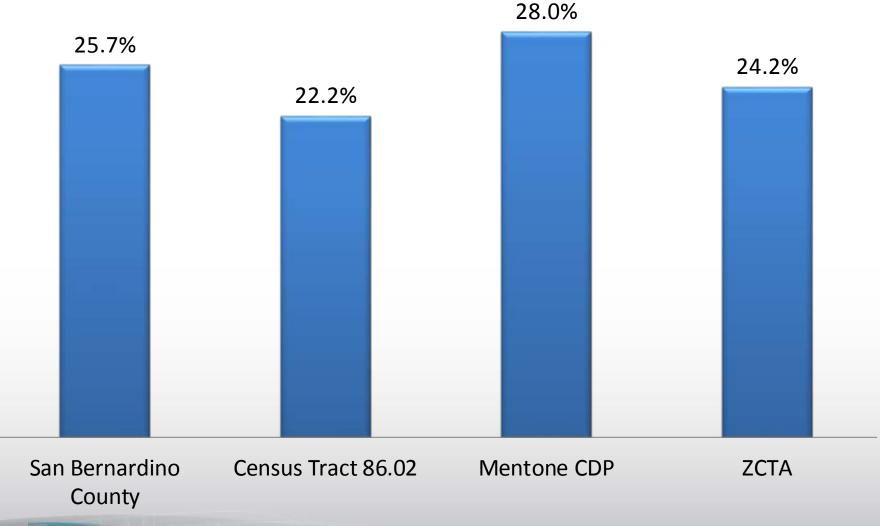
Less Than High School Diploma

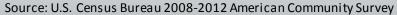




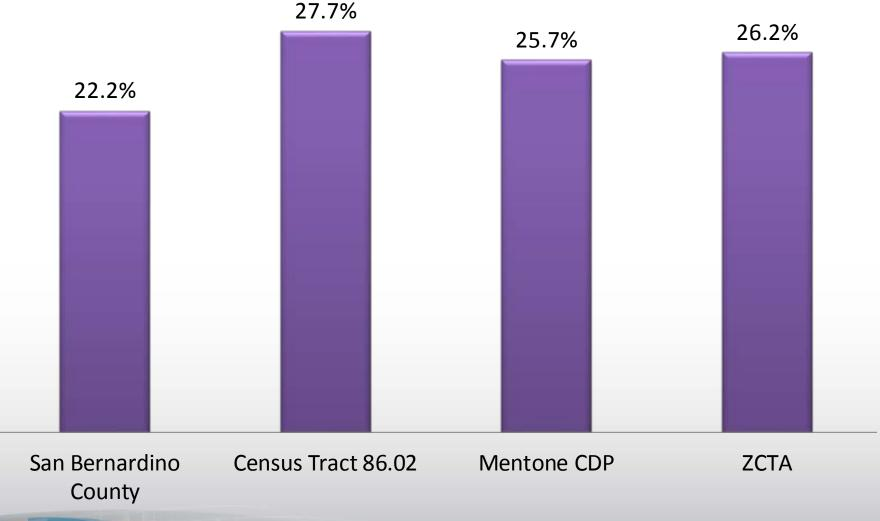


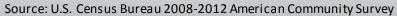
High School Diploma or Equivalent






Some College - No Degree





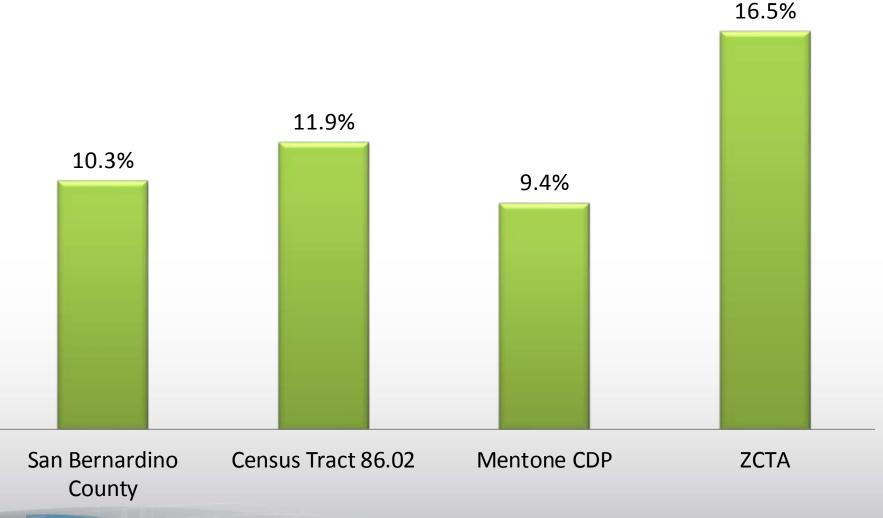
Associate's Degree



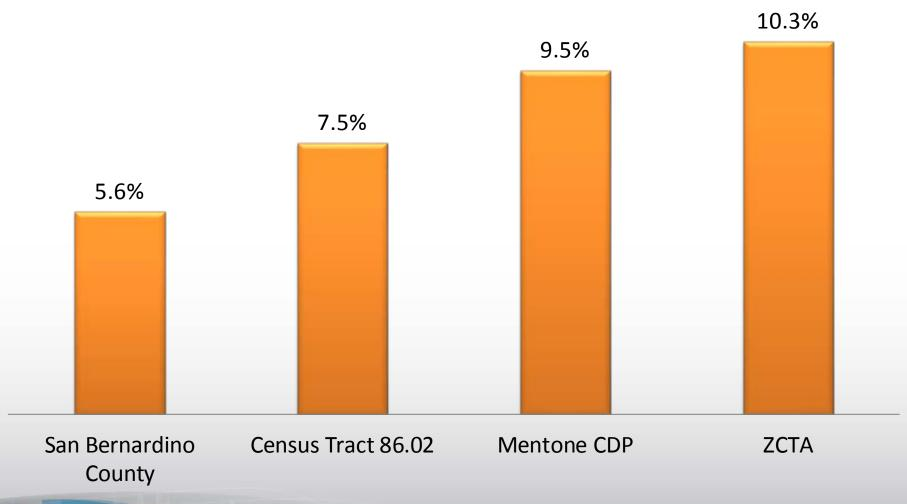




Bachelor's Degree

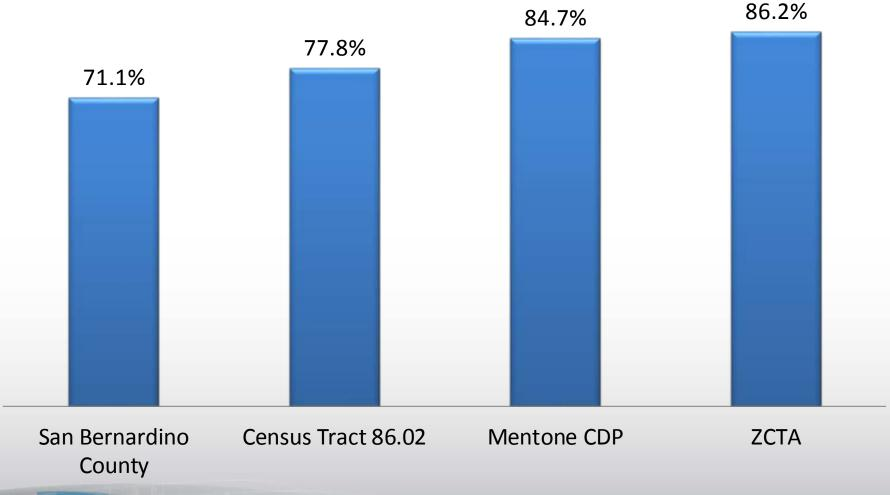


Graduate or Professional Degree



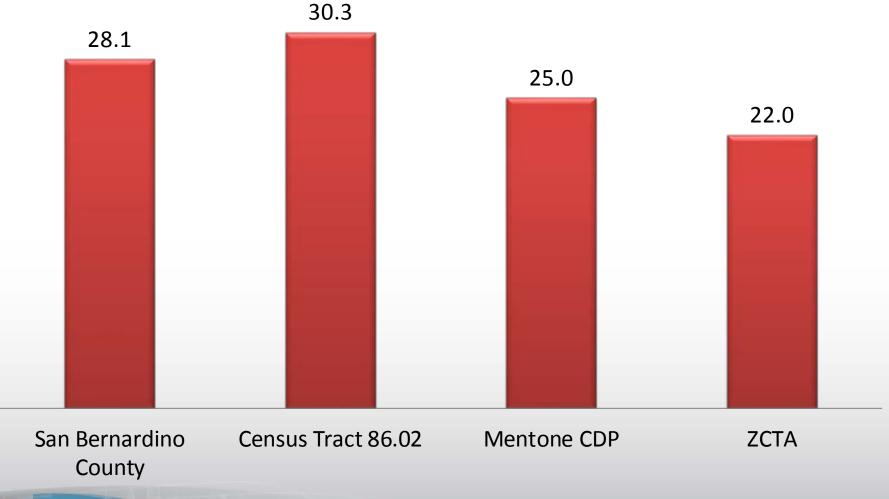



High School or higher





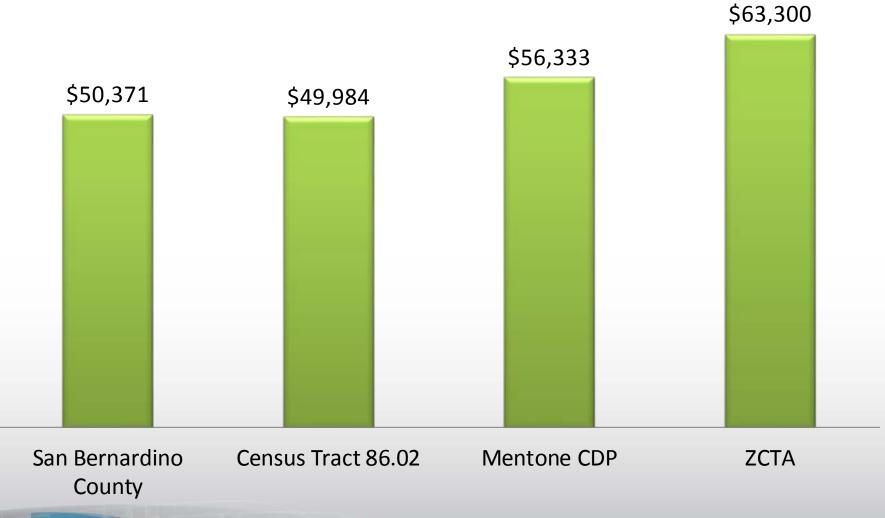
Commuting to Work (Mean Travel Time - minutes)

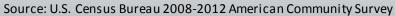




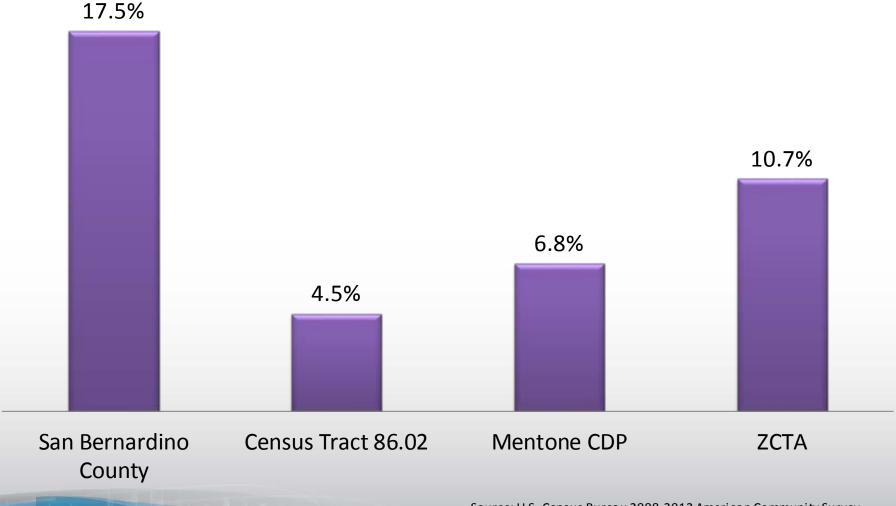



Median Household Income



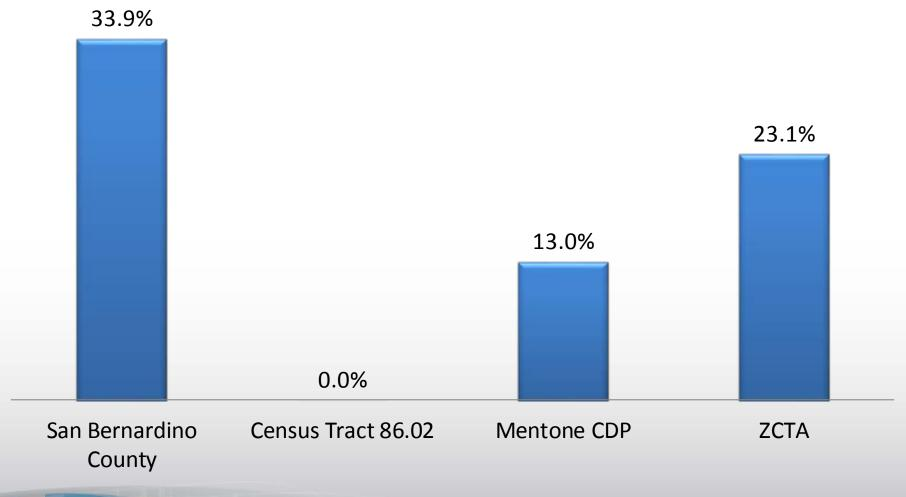


Families below Proverty Level



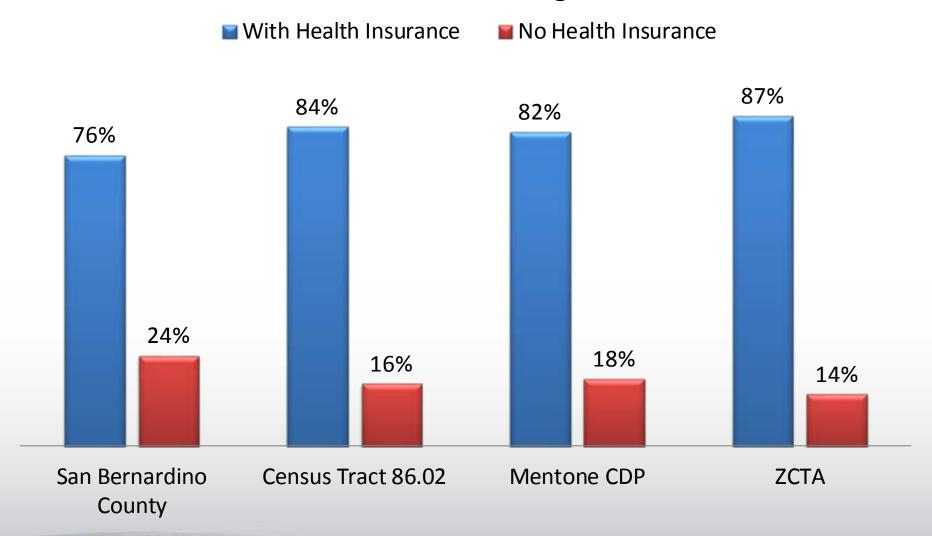


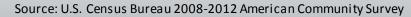
Female Householder (no husband) below Poverty Level





Insurance Coverage

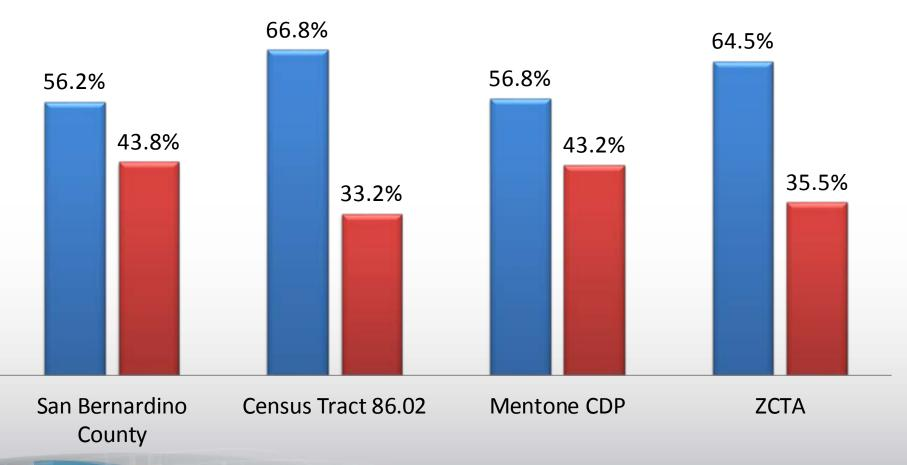






Tenure

■ Owner Occupied ■ Renters





Overview

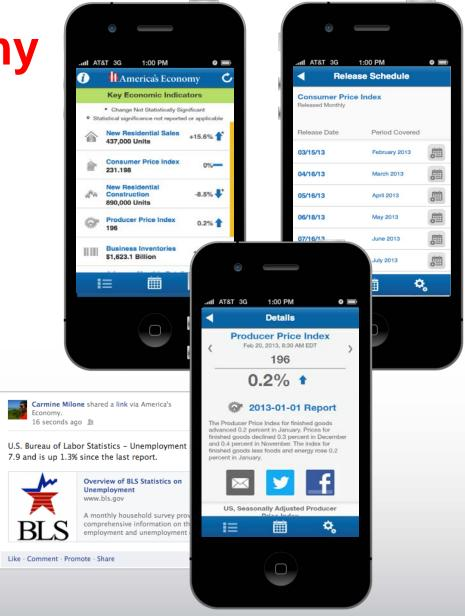
- Importance of Census Bureau Data
- Censuses, Surveys and Estimates
- Decennial Census and the American Community Survey (ACS)
- Statistics
 - Selected ACS Characteristics: Census Tract, Census
 Designated Place (CDP), County, and Zip Code Tabulation
 Area (ZCTA)
- Accessing Census Bureau Data

Mobile Apps census.gov/mobile



America's Economy

- Provides the latest data for the principal federal economic indicators, including BEA and BLS; 20 indicators
- Allows businesses to have this information at their finger tips when making important decisions everyday.
- Added BLS's Consumer Price
 Index (CPI), Producer Price Index
 (PPI) and Non-farm Payroll; Rental
 Vacancy Rates





dwellr

- Uses your preferences to create a list of top 25 places and gives you information about each one.
- Uses the GPS feature in your phone to provide you with statistics for your current location.
- Uses statistics that are powered by the American Community Survey,


POP QUIZ



- This new mobile app from the Census Bureau challenges a user's knowledge of the 50 states and the District of Columbia.
- Census PoP Quiz is available for download to Android and Apple products.

Census Data Products

- Population Finder
- Quick Facts
- Easy Stats
- Census Explorer
- Community Facts in AFF
- Narrative Profiles
- Address Search & Census Tract Data



Contact Information:

Armando Mendoza Los Angeles Regional Office Partnership and Data Services 888.806.6389

Email: <u>armando.mendoza@census.gov</u>

Telephone: 818.554.3606

